
LEBANON, NH – HARTFORD, VT 16148



I-89 N.B. & S.B. over the Connecticut River & New England Central R.R.



McFarland Johnson

Purpose of Meeting

- > Review Existing Bridge Conditions
- > Review Proposed Bridge Improvements
- > Review Traffic Control Strategy
- > Review Natural & Cultural Resources
- > Review Project Cost & Schedule
- > Seek Public Input

rans Working to Get You The

New Hampshire

Regional Overview





NcFarland Johnson 📎

Existing Bridges

> Originally Constructed in 1966

- Deck Repaired in 1984
- Deicing System Installed on S.B. Bridge in 2006
- Major Structural Steel Repairs in 2011

> Existing Bridge Condition

- Structurally Deficient State Redlist
- Deck in Poor Condition
- Substructure in Satisfactory Condition
- Bridge Rail & Approach Rail is Substandard
- Shoulder Widths are Less Than Desirable



Existing Bridge Condition







Existing Bridge Condition





McFarland Johnson

Proposed Bridge Improvements

> Superstructure Replacement


- Replacing Existing Painted Steel Girders
- Nominal Increase (\$0.9M) in Initial Capital Cost
- Lowest Life Cycle Cost

> Median In-Fill Bridge Widening

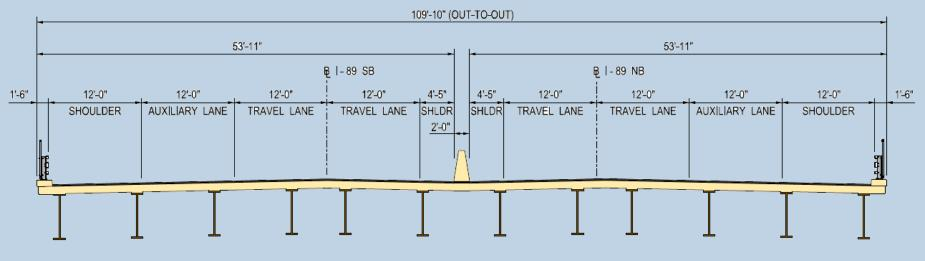
- Provides Flexibility for Traffic Control
- Improves Roadway Safety
- Minimizes Project Impacts (ROW & Environment)



Typical Bridge Sections



EXISTING BRIDGE SECTION

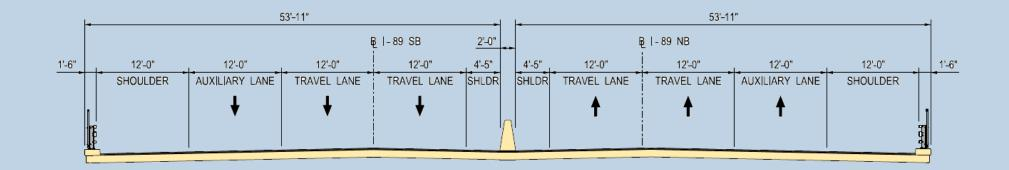


PROPOSED BRIDGE SECTION

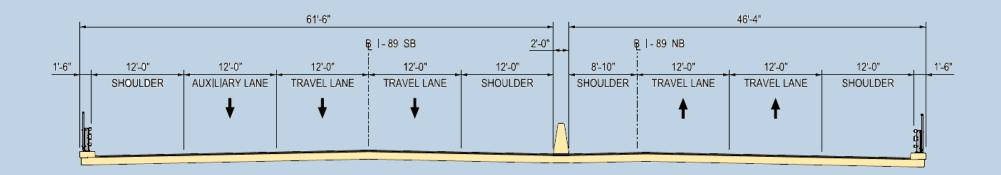


McFarland Johnson

Possible Lane Configurations



3 LANES NORTHBOUND AND SOUTHBOUND

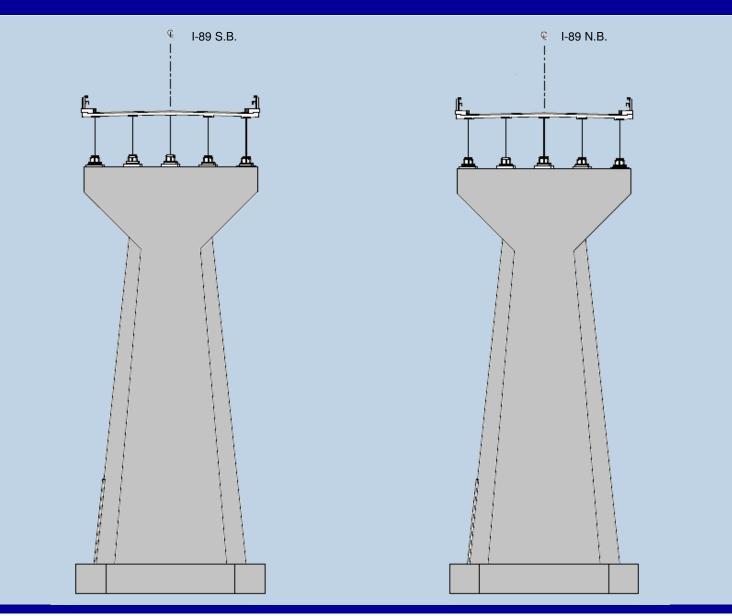


3 LANE SOUTHBOUND INTERSTATE



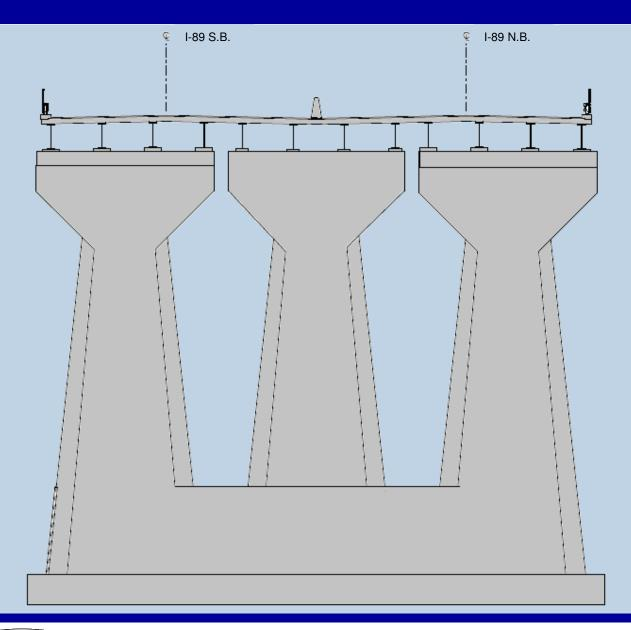
McFarland Johnson

Existing Pier Configuration





Proposed Pier Configuration





McFarland Johnson

Construction Access

Temporary Work Trestles or Barges

Temporary — Access Roads





Construction Access







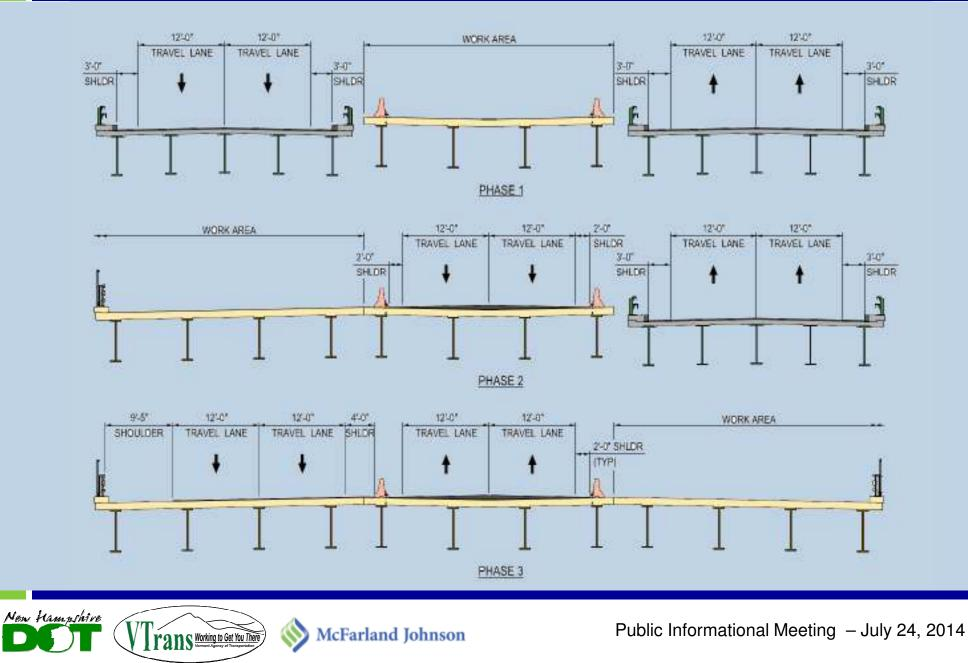
McFarland Johnson

Roadway Plan





Traffic Control Strategy



Natural Resources



> Floodplains







Natural Resources




McFarland Johnson

rans Working to Get You There Vermont Agency of Transportation

> Rare Species

- Cobblestone Tiger Beetle
- Tule Bluet
- Mudflat Spikesedge
- Siberian Chives
- Musk Flower
- Bald Eagle
- Dwarf Wedge Mussel in the vicinity but too far away to be a concern. (USFW)

Cultural Resources




rans Working to Get You Th

McFarland Johnson

> Historic Resources

- Existing bridges are exempt from Section 106 review (Interstate System)
- New England Central Railroad (NECRR) corridor was recently identified as a linear historic district eligible for the National Register.

Cultural Resources



ans Working to Get You T

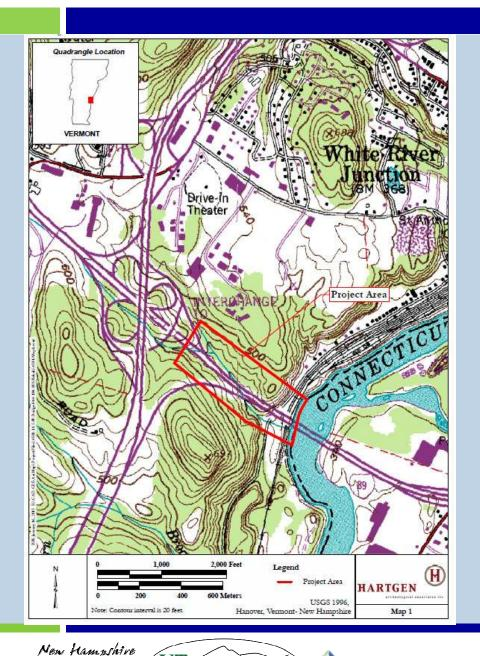
McFarland Johnson

New Hampshire

> Historic Resources

Section 106 of the National Historic Preservation Act offers those that possess a direct interest in historical resources, including town officials and Historical Societies, an opportunity to become more involved in an advisory role during project development as "Consulting Parties." Those interested would need to indicate so in writing to the Federal Highway Administration.

Cultural Resources




rans Working to Get You The

> Archeological Resources

- Phase 1A Archeological Study
 Completed in 1994 for I-89 Exit 20
 Project in Lebanon
- Phase 1A Archeological Study
 Completed in 2013 for I-89 corridor in VT
- Three Areas of Sensitivity Identified in VT



Permitting & Approvals



- NEPA Categorical Exclusion
- NHDES Wetland Permit
- NHDES Shoreland Notification
- VT Stream Alteration
- VT Stormwater Discharge
- Army Corps PGP
- Coast Guard Bridge Permit
- Essential Fish Habitat



Project Cost Estimate

> Bridge Rehabilitation & Widening

\$38M Project Cost Estimate (\$35M Construction)

Funded in 2018 & 2019 in Draft Ten-Year Plan



Project Schedule

Part A - Preliminary Design (2013 - 2014)

- Bridge Rehabilitation Study
- Preliminary Design Plans
- NEPA Approval
- Public Informational Meetings (July & October 2014)

> Part B - Final Design (2015 - 2016)

- Environmental Permitting
- Final Design & Contract Plans

3-Phase Construction (2018 – 2020) Phase 1 – Median Bridge & Roadway Phase 2 – S.B. Bridge & Roadway

Phase 3 – N.B. Bridge & Roadway

Your Input is Needed!


- Northbound Lane Configuration
 3 N.B. Lanes vs. 2?
- > River Usage

Recreational, Commercial, Width Requirements?

Emergency Response Provisions
 Mutual Aid Agreements?



QUESTIONS?





McFarland Johnson

Regional Overview





NcFarland Johnson 📎